












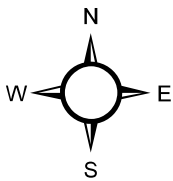
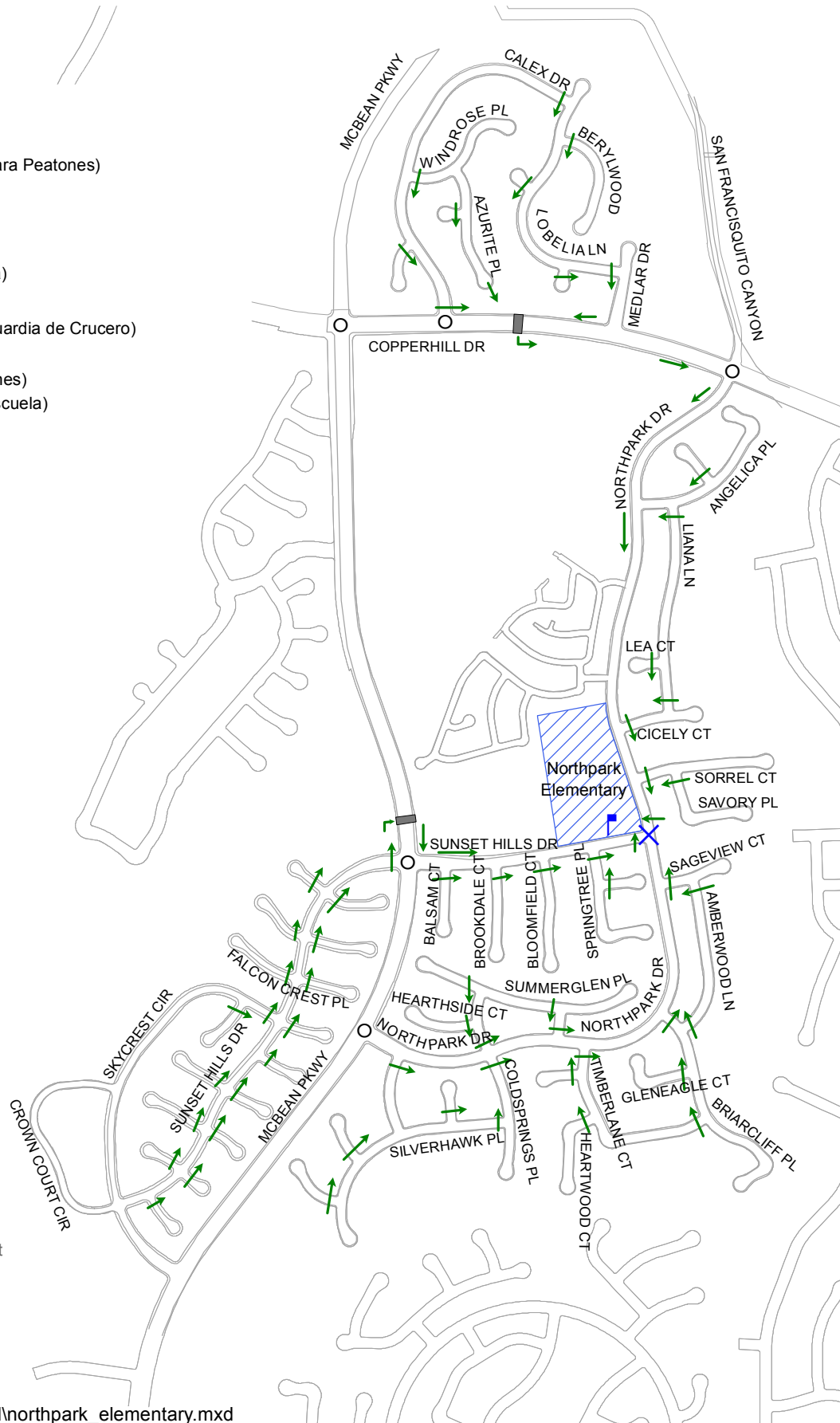


# SUGGESTED ROUTE TO SCHOOL PLAN

## *For Northpark Elementary*

### Legend

-  Suggested Crossing (Cruce Sugerido)
-  Pedestrian Walkway (Paseo) (Paseo para Peatones)
-  3-Way Stop (3-Via Alto Signo)
-  4-Way Stop (4-Via Alto Signo)
-  Primary Entrance (Primera Entrada)
-  Secondary Entrance (Segunda Entrada)
-  Crossing Guard (Guardia Del Crucero)
-  Signal and Crossing Guard (Señal y Guardia de Crucero)
-  Traffic Signal (Señal de Trafico)
-  Overhead (Pasea Puente para Peatones)
-  Northpark Elementary (Localidad de Escuela)



The City of Santa Clarita does not warrant the accuracy of the data and assumes no liability for any errors or omissions.

**UPDATED: JULY 2011**